5-year Photo Comparisons for 14-22 La Villita, 4 photopoints

GRGWA: La Villita 14-22

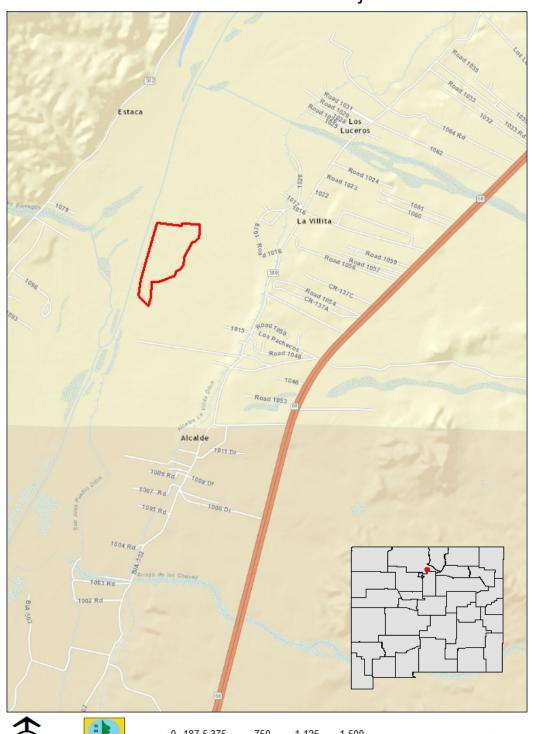
2015 pre-treatment photos: taken January 6, 2015 by Jacob Key & Kathryn Mahan, NMFWRI
2019 post-treatment photos: taken November 12, 2019 by Carmen Briones, Raymundo
Melendez, Karlee Rogers & Iman Chudnoff, NMFWRI

Contact:

Kathryn Mahan, Carmen Briones, or Raymundo Melendez, Monitoring Specialists, NMFWRI


Office: 505.426.2279 Cell: 620.288.0333 Email: krmahan@nmhu.edu

14-22 La Villita 6 & 7 Project











Pre-treatment imagery, courtesy of Google Earth (2013 above, no imagery for 2014 found)




Post-treatment imagery, courtesy of Google Earth (2017 above, most recent as of 5/27/2020)




14.22_1, facing north (2015 above, 2019 below)





14.22_1, facing east (2015 above, 2019 below)





14.22_1, facing south (2015 above, 2019 below)





14.22_1, facing west (2015 above, 2019 below)



 * Original area where photos from 2015 taken not found or match to GPS coordinates given in 2019.

*2019 LAV1 photos taken at new random azimuth and logged on photo log.



14.22_2, facing north (2015 above, 2019 below)





14.22_2, facing east (2015 above, 2019 below)





14.22_2, facing south (2015 above, 2019 below)





14.22_2, facing west (2015 above, 2019 below)





14.22_3, facing north (2015 above, 2019 below)





14.22_3, facing east (2015 above, 2019 below)





14.22_3, facing south (2015 above, 2019 below)





14.22_3, facing west (2015 above, 2019 below)

