## Valencia SWCD Los Lunas Bridge - Belen

10-year Monitoring Report

2023



Prepared by
Alex Makowicki & Patrick Clay Goetsch
With the 2016 work of Kathryn R Mahan & Daniel Hernandez
and the 2011/2012 work of Joe Zebrowski,
New Mexico Forest and watershed Restoration Institute
for the Greater Rio Grande Watershed Alliance





# Contents

Acronyms and Abbreviations	3
Purpose of Report	4
Ecological Context of Bosque Restoration	4
Monitoring and Field Methods	5
Original (2012) protocols	5
5 and 10-year revisits (2016 and 2022) protocols	6
	7
Personnel Involved	7
Bosque Ecological Monitoring Program Sites	7
Los Lunas Bridge Project	8
Tree Component	14
Next steps (monitoring)	20
References	21
Appendix I – Plot Coordinates Table	22
Appendix II – Modified Hink and Ohmart Categories, from NMRAM	23
Appendix III – Sample Datasheet	26
Appendix IV – Fuels Transect Data Sheet	30
Appendix V – Photo pages	31

# Acronyms and Abbreviations

Acronym, Abbreviation, or Term	Explanation or Definition as used by NMFWRI
FSA	Farm Service Agency, a department of the USDA
GIS	Geographic Information Systems
GRGWA	Greater Rio Grande Watershed Alliance
LIDAR	Light detecting and ranging, a remote sensing technique using light to gather
	elevation data
NHNM	Natural Heritage New Mexico
NMDGF	New Mexico Department of Game and Fish
NMED SWQB	New Mexico Environment Department Surface Water Quality Bureau
NMFWRI	New Mexico Forest and Watershed Restoration Institute
NMHU	New Mexico Highlands University
NMRAM	New Mexico Rapid Assessment Method, version 2.0
NRCS	Natural Resource Conservation Service
PC	Plot center
RGIS	Resource Geographic Information System
SWCD	Soil and Water Conservation District
USDA	United States Department of Agriculture
USGS	United States Geological Survey
WQCC	Water Quality Control Commission
WSS	Web Soil Survey, a soils database of the NRCS

## Purpose of Report

This report covers pre-treatment and 5 and 10-year-post-treatment vegetation monitoring assessments performed on non-native phreatophyte removal projects near Belen, NM submitted by the Valencia Soil and Water Conservation District to the Greater Rio Grande Watershed Alliance in 2011. Following a discussion of the ecological context, and our monitoring methods, we present pertinent background, observations, and assessment results for each project.

## **Ecological Context of Bosque Restoration**

Neither the challenges nor the importance of working in the bosque and other riparian areas in New Mexico today should be underestimated. According to the New Mexico Department of Game and Fish Conservation Division, wetlands and riparian areas comprise approximately 0.6 percent of all land in New Mexico (2012). Despite this small percentage, estimates of New Mexican vertebrate species depending on wetland and riparian habitat for their survival ranges from 55% (New Mexico Department of Game and Fish Conservation Services Division, 2012) to 80% (Audubon New Mexico, 2013). These areas also provide flood mitigation, filtration of sediment and pollutants, and water for a variety of purposes including groundwater recharge (Audubon New Mexico, 2013). In addition, native vegetation such as cottonwoods has cultural significance to many communities.

As much as these areas are disproportionately important to ecosystems and human communities, they are equally disproportionately impacted by disturbance. Anthropogenic impacts with major consequences for our riparian areas include dams, reservoirs, levees, channelization, acequias and ditches, jetty jacks, riprap and Gabion baskets, urbanization, removal of native phreatophytes, grazing by domestic livestock, excessive grazing pressure by native ungulate populations absent natural predation cycles, beaver removal, logging, mining, recreation, transportation, introduction and spread of invasive exotic species, groundwater extraction, altered fire and flood regimes, drought and climate change (Committee on Riparian Zone Functioning and Strategies for Management, et al., 2002). Statewide, it is estimated that as much as 90% of New Mexico's historical riparian areas have been lost (Audubon New Mexico, 2013), and approximately 39% of our remaining perennial stream miles are impaired (New Mexico Department of Game and Fish Conservation Services Division, 2012).

New Mexico *is* fortunate enough to have the Middle Rio Grande Bosque, the largest remaining bosque in the Southwest (USDA USFS, 1996). However, over the past two decades, the number of fires in the bosque has been increasing. Historically, the primary disturbance regime in the bosque has been flooding, not fire, which means the system is not fire-adapted. In fact, native species like cottonwood resprout from their roots after floods and need wet soils to germinate from seed. Flooding also promotes decomposition of organic material and keeps the soil moist which reduces the likelihood of fire. Today, overbank flow is uncommon in many areas of the Rio Grande due to the heavy alteration of the channel and flow regimes (two obvious examples are the structures defining the upper and lower extent of the Middle Rio Grande: Cochiti Dam and Elephant Butte Reservoir). This has led to low fuel moisture content and high fuel loads, as well as increased human presence in the riparian area. As a result, bosque fires are more common and more severe: they kill cottonwoods and other native species, creating spaces which are filled by non-native species such as salt cedar, Russian olive, Siberian elm, and Tree-of-Heaven. We are constantly learning more about how these species can exploit and encourage a riparian fire regime, in addition to many other changes they bring to ecosystems.

Efforts geared toward the removal of these nonnative species can help to reduce fire risk, preserve native vegetation, and be part of a larger effort to restore the bosque and the watershed as a whole to a more natural and functional ecosystem. The Greater Rio Grande Watershed Alliance (GRGWA) has been working on these issues with a variety of collaborating organizations and agencies within the Rio Grande basin for several years. Since 2013, the New Mexico Forest and Watershed Restoration Institute (NMFWRI) has been working with GRGWA and the Claunch-Pinto Soil and Water Conservation District (SWCD) to begin construction of a geodatabase for all of GRGWA's non-native phreatophyte removal projects as well as to perform the formal pre- and post-treatment monitoring, utilizing a range of field methods as well as LIDAR analysis where appropriate and available.

## Monitoring and Field Methods

## Original (2012) protocols

Due to the short timeframe between project selection and implementation in 2011/2012, only a narrow window was available to perform pre-treatment monitoring. That window was outside the optimum season for performing vegetation monitoring in this type of landscape. For that reason, a hasty monitoring protocol was developed. This protocol was based on placing photo point plots at locations distributed across the project area and representative of the diversity of the project area. In addition, an estimate of ground and canopy cover by percent within a 1/10-acre circular plot centered at the photo point was determined using ocular estimates. Overstory canopy was determined for a 1/10-acre circular area, also centered at the photo point. Finally, a Hink & Ohmart style vegetation structure assessment was performed. Vegetation species that were observed at each plot and in the project area were recorded. The plot size and density of observations limit the utility of this monitoring for describing overall site conditions or for generating any meaningful statistics.

Cover	Cover (%)										
Tree canopy	Seedlings/ <5'/5 -		Sh	rubs	Gramanoid	Forbs	Litter	Bare Soil	Rock	Gravel	Water or wet

Figure 1. Categories used for percent cover estimates.

A base map of the project location was constructed using project boundary data provided by New Mexico State Forestry. Planned photo points were selected by visual inspection of May 2011 true-color digital orthorectified aerial photography obtained from the United States Department of Agriculture (<a href="http://datagateway.nrcs.usda.gov/">http://datagateway.nrcs.usda.gov/</a>). A GIS file for the photo point plots was created using ArcGIS software. Coordinates were derived from the GIS file and loaded into a Garmin GPS 60 CSx Global Positioning System and a Trimble 2005 GeoXM Global Positioning System. The Garmin GPS was used to navigate to the general location of the planned photo point. The actual location of the photo point was determined by visual inspection of the area and selection was based on the ability to physically occupy a position at or near the planned point. The coordinates of the photo point were then collected using the more precise Trimble GeoXM GPS.

Once the plot location was determined, a 1/100 acre radius plot was established by placing pin-flags at 11′ 9″ from plot center in each cardinal direction. Photos were taken from plot center in each cardinal direction and from a distance north of plot center (66′, where possible) toward plot center. Ocular estimates were made of understory canopy and ground cover within the 1/100 plot. Overstory canopy cover was estimated using a concave spherical densiometer, with measurements made in four cardinal directions, approximately mid-way between plot center and the edge of the 1/100-acre plot. This method provides an estimate of canopy cover for a 1/10-acre area centered on the plot. A Hink & Ohmart structure class determination was made using a worksheet developed by SWCA Environmental Consultants (see datasheet example in Appendix III). Finally, plant species observed within the 1/10 area around the plot were recorded, as were other comments document conditions at the plot.

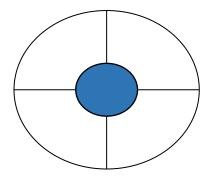


Figure 2. example of plot layout. The outer circle represents the 1/10 acre plot and the blue circle is the 1/100 plot

#### 5 and 10-year revisits (2016 and 2022) protocols

To allow comparisons between site conditions, the original site protocols were employed for the 5 and 10-year revisits as well as newer protocols for the 10-year revisit.

Plot locations as recorded in 2011 and 2016 were found using a Garmin GPS, and all plot setup and measurements were the same as in 2011 and 2016, with a few exceptions. In 2016 a ground cover category was added for plant basal/bole, which was omitted from the ground cover in 2011. Further, for both 2016 and 2022 monitoring, in addition to the original Hink and Ohmart structural classification, we recorded the structure type within a modified Hink and Ohmart classification system (see Appendix II). This second Hink and Ohmart-based system is used by the NMED as part of the modified NMRAM protocol employed for pre-treatment monitoring on GRGWA projects beginning in 2013. Additions in 2022 were the inclusion of NMFWRI's Riparian Common Stand Exam-based protocols (https://nmfwri.org/wpcontent/uploads/2020/07/GRGWA\_plotprotocols\_Instructions\_datasheets\_with cheatsheets\_3.1.2020km.pdf) which added measurements of soil texture; ground and aerial cover on the entire plot as well as aerial cover by individual species, seedling and sapling tallies and individual tree measurements (Appendix III). Individual tree measurements included establishing a witness tree when available, measuring tree height, diameter at breast height (DBH), live crown base height and overall health of the tree. Fuel transects were also established. (Appendix IV).

For the sake of continuity, site visits were made around the same time of year as 5 and 10 years prior, even though this was not the ideal season for plant identification in either case. It is worth noting that the winter of 2016/2017 was warmer than the winter of 2011/2012, so even though site visits were conducted around the same time of year, plant communities differed. This is especially obvious in the photographs (Appendix V).

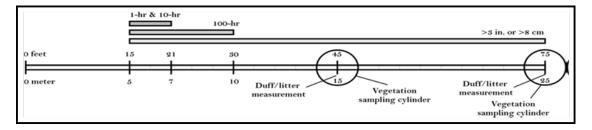


Figure 3. Example of fuels transect

#### Personnel Involved

#### 2012 Monitoring Team:

• Joe Zebrowski, New Mexico Forest and Watershed Restoration Institute

#### 2016 New Mexico Forest and Watershed Restoration Institute Monitoring Team:

- Kathryn R Mahan, Ecological Monitoring Specialist
- Christopher B Martinez, Monitoring Technician (NMHU Student Intern)
- Daniel Hernandez, Ecological Monitoring Technician

#### Other persons contacted 2012:

- Charlie Lujan, Valencia Soil and Water Conservation District
- Madeline Miller, Valencia Soil and Water Conservation District

### Other persons contacted 2016:

Madeline Miller, Valencia Soil and Water Conservation District

## Bosque Ecological Monitoring Program Sites

Four Bosque Ecological Monitoring Program (BEMP) monitoring sites were located within the site: LL\_1, LL\_2, LL\_3 and LL\_4. The points followed a line northeast to southwest on the west side of the Rio Grande, between the levee road and drain. These sites were likely disturbed during the treatment activity. GRGWA monitoring now strives to integrate BEMP monitoring into the overall project monitoring scheme.



### Los Lunas Bridge 2011 Project

Figure 4. BEMP sites present on the Los Lunas Bridge project.

# Los Lunas Bridge Project

The project is located within Valencia County, NM, east of the city of Los Lunas (see Figure 1 below). It is on the west side of the Rio Grande, between the levee road and drain.

The nearby city of Los Lunas receives an average of 9.75 inches of precipitation annually. The average high temperature is 94 degrees in July, and the average low is 18 in December and January (U.S. Climate

Data, 2017). According to the NRCS Web Soil Survey, the four project areas are comprised of <1% Riverwash and the remainder Mixed alluvial land. Ecological sites within this project include R042XA055NM Salty Bottomland (USDA NRCS, 2016).

Salty Bottomland can support a range of plant communities which typically include cottonwood, salt cedar, mixed exotics (dominated by Russian olive/ Russian knapweed/ etc.), saltgrass and saltgrass-sacaton, and bottomland grassland (possibly dominated by saltgrass, giant sacaton, dropseed, muhly, burrograss, alkali sacaton, galleta, vinemesquite, and/or tobosa). Typically, the vegetation consists of a shrub/grass mixture characterized by fourwing saltbush and greasewood. Tall, mid-grass, and short grasses are present. Blue grama, foxtail, sand dropseed, spike dropseed, giant dropseed, New Mexico feathergrass and tansymustard are common. When the plant community deteriorates, there is an increase in amounts of shrubs and short grasses (USDA NRCS n.d.).

Pre-treatment monitoring was conducted at this site on January 30, 2012 as part of a restoration project non-native phreatophytes scheduled for 2011-2012. Post-treatment monitoring was conducted December 18, 2016; all sites are located on the west side of the Rio Grande, between the levee road and drain. The project was sponsored by the VSWCD. Restoration goals include enhancing wildlife and removing nonnative woody invasives.



Figure 5. Los Lunas Bridge projects in geographic context.

## **Site Summary**

### 2012 Los Lunas Bridge Site observations:

The project area is moderately wooded, with a light, multi-tiered understory. It had been treated in the mid-2000s. Much of the area consists of grassy openings. Large downed woody debris and masticated material was present throughout the site. Rows of jetty jacks, joined by cables, also traverse the site in several locations. Since monitoring was done so late in the fall, sparse forb and grasses cover may be attributed to seasonal dormancy. The plots were assessed to fall in Hink & Ohmart Structure Classes 2 and 4. Identification of forb, grasses and some shrub species was also impacted by the limited plant identification skills of the monitoring team and by the season. Treatment by the NM Inmate Work Crew had already started in the northern portion of the project area; however, this did not affect the sampling sites.

#### 2016 Los Lunas Bridge Site observations:

Tansyaster, silverleaf nightshade, coyote willow and Rio Grande cottonwood are some of the native species recorded in both 2012 and 2016. One of the target species, Russian olive, was present on plots both years, while Siberian elm and Salt cedar, were new additions in 2016. The plots were assessed to fall in Hink & Ohmart Structure Classes 2, 4 and 5. Identification of forb, grasses and some shrub species was also impacted by the limited plant identification skills of the monitoring team and by the season.

**2023** Los Lunas Bridge Site Observations: The project area was rampant with homeless encampments and trash. Ecologically it contained dense stands of *S. exigua*. Throughout the project fallen cottonwoods were cut and organized in firewood piles and social trails ran through the area. The site serves many purpose for locals who are granted access through a permitting system via Middle Rio Grande Conservation District. Recently (winter 2023) there was a small fire in the area.


# Los Lunas Bridge 2011-2023

# **Observed plant species**

11.16 Los Lunas Bridge						
Vegetation Type/Year		2011		2016		2022
Graminoids	X	Unknown	X Elymus elymoides Sporobolus airoides Elymus canadensis L. Panicum obtusum Sporobolus contractus Thinopyrum intermedium	Unknown Squirreltail grass Alkali Sacaton Canada wild rye Vinemesquite grass Spike dropseed Intermediate wheatgrass	Elymus elymoides Sporobolus airoides Setaria leucopila	Western Wheatgrass Alkali Sacaton Streambed Bristlegrass
Forbs	Solanum elaeagnifolium Helianthus annus	Silverleaf Nightshade Common Sunflower	Solanum elaeagnifolium Conyza canadensis Psilactis asteroides Ratibida columnaris Salsola tragus L. X	Silverleaf Nightshade Marestail Tansyaster Mexican hat Russian thistle Unknown	Apocynum spp	Dogsbane
Cactus						
Shrubs	Salix exigua Forestiera neomexicana	Coyote Willow New Mexico Olive	Salix exigua	Coyote Willow	Salix exigua X	Coyote Willow Unknown
Trees	Elaeagnus angustifolia Populus deltoides	Russian Olive Rio Grande Cottonwood	Elaeagnus angustifolia Populus deltoides Ulmus pumila Tamarix ramosissima	Russian Olive Rio Grande Cottonwood Siberian Elm Salt Cedar	Elaeagnus angustifolia Populus deltoides Ulmus pumila Morus alba	Russian Olive Rio Grande Cottonwood Siberian Elm White Mulberry

Figure 6. Species list for entire project area.

The majority of the "new" plants observed in 2016 were native species, although Russian thistle joined the herbaceous understory. Of the target species, Russian olive was present both years, and salt cedar and Siberian elm appeared in measurements in 2016. In both years, identification of forb, grasses and some shrub species was impacted by both the plant identification skills of the monitoring team and by the season.



### Tree Component

The tree component consists of data collected on the 1/10 acre plot Measurements of tree's diameter at breast height (DBH), height, live crown base height, condition (live, sick or dead), and any significant mistletoe damage. We analyze tree density using Trees Per Acre (TPA) and basal density Basal Area Per Acre (BA/AC). There was a large number of saplings within the project. Many of our plots were in open canopy areas and *S. exigua* is very good at filling in empty spaces.

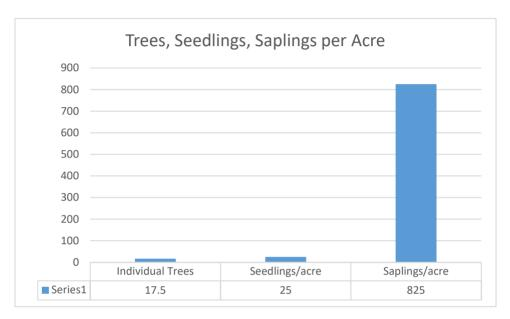


Figure 8. Displays Individual trees, seedlings and saplings per acre on the 1/10 acre plot

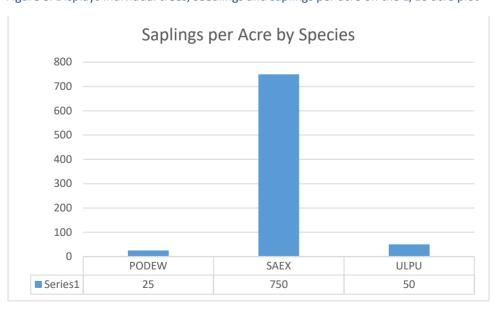


Figure 9. Displays saplings species per acre on the 1/10 acre plot. *P. deltoides spp. Wislizeni, S. exigua* and *Ulmus pumila* 

## **Understory and Bosque Floor Components**

As described above, percent ground cover was estimated at each plot within the 1/100<sup>th</sup> acre subplot. Total aerial cover may exceed 100% due to vegetation stacking on top of each other. Of interest is the loss of canopy cover, graminoid cover and forb cover after 2016. Shrubs less then five feet increased. Within ground cover measurements, litter decreased coverage while bare soil increased.

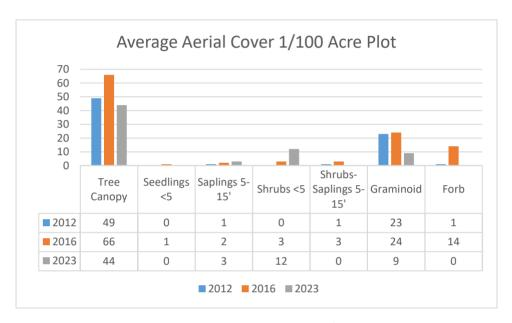


Figure 10. Displays the average aerial cover for the entire

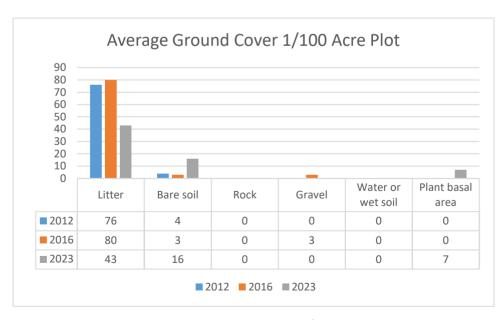


Figure 11. Displays average ground cover for the entire

LL\_1 Aerial & Ground Cover

		Aerial cover										
Year	Tree Canopy	Seedlings <5	Saplings 5-15'	Shrubs <5	Shrubs- Saplings 5-15'	Graminoid	Forb					
2012	42%	0%	0%	0%	2%	0%	0%					
2016	54%	0%	0%	5%	10%	5%	5%					
2023	48%	0%	2%	75%	0%	1%	0%					

		Ground cover										
	Bare				Water or wet	Plant basal						
Year	Litter	soil	Rock	Gravel	soil	area						
2012	98%	2%	0%	0%	0%	n/a						
2016	95%	0%	0%	0%	0%	5%						
2023	85%	0%	0%	0%	0%	15%						

\_\_\_\_\_

**2012 Hink & Ohmart Type**: 2

**2016** Hink & Ohmart Type: 5 **2016** Modified Hink & Ohmart Type: 5

**2023** Hink & Ohmart Type: 5 **2023** Modified Hink & Ohmart Type: 5

**2012 Comments**: Masticated /mulched material present

**2016 Comments**: Center photo taken at 37 ft. due to limited visibility – coyote willow dominated the area. Yerba mansa was nearby. Terrain was uneven.

**2023 Comments:** Open canopy of cottonwoods in the south and east, with dense willow thickets to the north and a patchy willow thicket to the west. Social trail to the east.

**Project**: Valencia SWCD **Project Unit**: Los Lunas Bridge **Plot**: LL\_2

LL\_2 Aerial & Ground Cover

		Aerial cover										
Year	Tree Canopy	Seedlings <5	Saplings 5-15'	Shrubs <5	Shrubs- Saplings 5-15'	Graminoid	Forb					
2012	79%	0%	0%	0%	0%	0%	10%					
2016	76%	0%	10%	0%	0%	5%	5%					
2023	73%	0%	0%	0%	0%	1%	0%					

		Ground cover										
Year	Litter	Bare soil	Rock	Gravel	Water or wet soil	Plant basal area						
2012	89%	1%	0%	0%	0%	n/a						
2016	90%	0%	0%	0%	0%	10%						
2023	99%	0%	0%	0%	0%	1%						

**2016** Hink & Ohmart Type: 2 **2016** Modified Hink & Ohmart Type: 2

**2023** Hink & Ohmart Type: 5 **2023** Hink & Ohmart Type: 5

------

**2012 Comments**: Large down woody debris, masticated material and jetty jacks in the area.

2016 Comments: None

**2023 Comments:** Mostly open with scattered cottonwoods, no herbaceous layer in understory, with dense woody debris to the south along with giant metal jacks. Social trail to the east.

LL\_3 Aerial & Ground Cover

			Aerial cover									
Year		Tree Canopy	Seedlings <5	Saplings 5-15'	Shrubs <5	Shrubs- Saplings 5-15'	Graminoid	Forb				
20	)12	42%	0%	0%	1%	1%	45%	1%				
20	)16	62%	0%	5%	5%	0%	50%	40%				

١	2023	84	0	5	0	0	15	0	
ı									

		Ground cover										
Year	Litter	Bare soil	Rock	Gravel	Water or wet soil	Plant basal area						
2012	54%	0%	0%	0%	0%	n/a						
2016	65%	5%	0%	0%	0%	30%						
2023	3	92	0	0	0	5						

.....

**2016** Hink & Ohmart Type: 2 **2016** Modified Hink & Ohmart Type: 2

**2023** Hink & Ohmart Type: 5 **2023** Modified Hink & Ohmart Type: 5

\_\_\_\_\_\_

**2012 Comments**: large down woody debris and masticated material present.

**2016 Comments**: Very good litter cover, four wing saltbush nearby.

**2023 Comments:** Open cottonwood canopy growing over dogbane in the north, with scattered Siberian elm and dense Russian olive to the south, open grass with some young cottonwoods and a patch of coyote willow to the west, with a social trail running through the eastern side of the area.

**Project**: Valencia SWCD

## **Project Unit**: Los Lunas Bridge

**Plot**: LL\_4

LL\_4 Aerial & Ground Cover

		Aerial cover									
Year	Tree Canopy	Seedlings	Saplings 5-15'	Shrubs	Shrubs- Saplings 5-15'	Graminoid	Forb				
2012	58%	0%	1%	0%	0%	45%	2%				
2016	72%	0%	%	0%	0%	25%	10%				
2023	57%	0%	10%	0%	0%	40%	0%				

			Ground	d cover		
Year	Litter	Bare soil	Rock	Gravel	Water or wet soil	Plant basal area
2012	53%	10%	0%	0%	0%	n/a
2016	60%	5%	0%	10%	0%	25%
2023	70%	7%	0%	0%	0%	23%

.....

**2016** Hink & Ohmart Type: 2 **2016** Modified Hink & Ohmart Type: 2

**2023** Hink & Ohmart Type: 4 **2023** Modified Hink and Ohmart Type: 2

\_\_\_\_\_\_

**2012 Comments**: Large down woody debris and some masticated/mulched material present.

2016 Comments: none.

**2023 Comments:** Open and grassy area with large cottonwood canopy to the north, dense coyote willow and grass to the east, with the south and west being open and grassy, with russian olive present in the south and a earth berm and levee jacks in the west.

# Next steps (monitoring)

From here on out, the goal of the GRGWA/ NMFWRI is that all sites will be revisited for post-treatment monitoring in 5-year intervals. It is our intention and expectation that the data collected in these intervals will reflect any significant changes in disturbance and ecological function of the site.

## References

- Audubon New Mexico. (2013). Water Matters: Water for New Mexico Rivers. Albuquerque, New Mexico: Utton Transboundary Resources Center.
- Brown, J. K. (1974). Handbook for Inventorying Downed Woody Material, USDA Forest Service General Technical report INT-16. *Handbook for Inventorying Downed Woody Material*. Ogden, Utah: USDA Forest Serivce Intermountain Forest and Range Experiment Station.
- Bureau of Land Management. (2006). *Grazing Management Processes and Strategies for Riparian-Wetland Areas, TR 1737-20*.
- Claunch-Pinto Soil and Water Conservation District on behalf of the Greater Rio Grande Watershed Aliance. (2015). *Request for Proposals for Greater Rio Grande Watershed Alliance Riparian Restoration Projects*. Mountainair, NM: Claunch-Pinto Soil and Water Conservation District.
- Committee on Riparian Zone Functioning and Strategies for Management, et al. (2002). *Riparian Areas:* Functions and Strategies for Management. Washington, D.C.: National Academy Press.
- Lightfoot, D. &. (2012). *Greater Rio Grande Watershed Alliance Riparian Restoration Effectiveness Monitoring Plan.* Albuquerque, NM: SWCA Environmental Consultants.
- Lightfoot, David & Stropki, C. (2012). Field Manual for Greater Rio Grande Watershed Alliance Riparian Restoration Effectiveness Monitoring. Albuquerque, NM: SWCA Environmental Consultants.
- Lizarazo, I., & Elsner, P. (2009). Fuzzy segmentation for object-based image classification. *International Journal of Remote Sensing*, 30.
- Muldavin, E. B. (2011). New Mexico Rapid Assessment Method: Montaine Riverine Wetlands. Version 1.1. Final report to the New Mexico Environment Department, Surface Water Quality Bureau. 90 pp. and appendices.
- New Mexico Department of Game and Fish Conservation Services Division. (2012). *Bridge and Road Construction/Reconstruction Guidelines for Wetland and Riparian Areas.*
- U.S. Climate Data. (2017). *Climate New Mexico*. Retrieved from U.S. Climate Data: http://www.usclimatedata.com/climate/new-mexico/united-states/3201
- USDA NRCS. (2016, 8 10). Web soil Survey. Retrieved from https://websoilsurvey.sc.egov.usda.gov/App/HomePage.htm
- USDA NRCS n.d. (n.d.). Ecological Site Description Salty Bottomland R042XA055NM.
- USDA USFS. (1996, September). Ecology, Diversity, and Sustainability of the Middle Rio Grande Basin, RM-GTR-268. (D. M. Finch, & J. A. Tainter, Eds.) Fort Collins, Colorado.

# Appendix I – Plot Coordinates Table

Name	Latitude	Longitude
LL_1	34.8031	-106.7210
LL_2	34.8019	-106.7220
LL_3	34.8001	-106.7230
LL_4	34.7979	-106.7250

## Appendix II – Modified Hink and Ohmart Categories, from NMRAM

The following is pages 39-41 in Muldavin et al.'s 2014 NMRAM for Montane Riverine Wetlands v 2.0 Manual (draft, not yet published)

## Vegetation Vertical Structure Type Definitions for NMRAM

Multiple-Story Communities (Woodlands/Forests)



Type 1 – High Structure Forest with a well-developed understory.

Tall mature to intermediate-aged trees (>5 m [>15 feet]) with canopy covering >25% of the area of the community (polygon)and understory layer (0-5 m [0-15 feet]) covering >25% of the area of the community (polygon). Substantial foliage is in all height layers. (This type incorporates Hink and Ohmart structure types 1 and 3.) Photograph on Gila River by Y. Chauvin, 2012.



Type 2 -Low Structure Forest with little or no understory.

Tall mature to intermediate-aged trees (>5 m [>15 feet]) with canopy covering >25% of the area of the community (polygon) and understory layer (1-5 m [3-15 feet]) covering <25% of the area of the community (polygon). Majority of foliage is over 5 m (15 feet) above the ground. (This type incorporates Hink and Ohmart structure types 2 and 4.) Photograph on Diamond Creek by Y. Chauvin, 2012.

Single-story Communities (Shrublands, Herbaceous and Bare Ground)



Type 5 - Tall Shrub Stands.

Young tree and shrub layer only (15-5 m [4.5-15 feet]) covering >25% of the area of the community (polygon). Stands dominated by tall shrubs and young trees, may include herbaceous vegetation underneath the woody vegetation. Photograph on San Francisco River by Y. Chauvin, 2012.



#### Type 6S-Short Shrub Stands.

Short stature shrubs or very young shrubs and trees (up to 1.5 m [up to 4.5 feet]) covering >10% of the area of the community (polygon). Stands dominated by short woody vegetation, may include herbaceous vegetation underneath the woody vegetation. Photograph on Lower Pecos River by E. Lindahl, 2008.



Type 6W-Herbaceous Wetland.

Herbaceous wetland vegetation covering >10% of the area of the community (polygon). Stands dominated by obligate wetland herbaceous species. Woody species absent, or <10% cover. Photograph of *Carex nebrascensis* meadow on upper Rio Santa Barbara by Y. Chauvin, 2009.



Type 6H-Herbaceous.

Herbaceous vegetation covering >10% of the area of the community (polygon). Stands dominated by herbaceous vegetation of any type except obligate wetland species. Woody species absent or <10% cover. Photograph on Diamond Creek by Y. Chauvin, 2012.

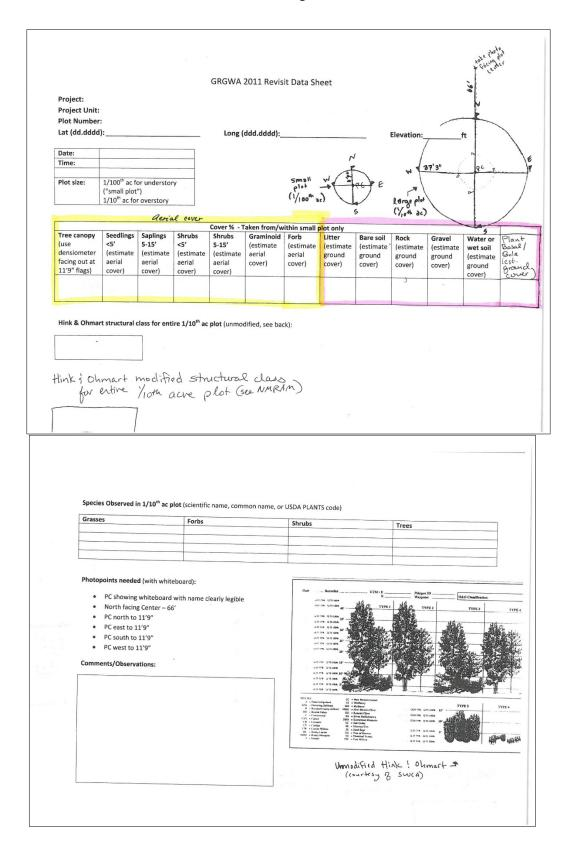


Type **7**-Sparse Vegetation/Bare Ground.

Bare ground, may include sparse woody or herbaceous vegetation, but total vegetation cover <10%. May be natural in origin (cobble bars) or anthropogenic in origin (graded or plowed earth) Photograph on Lower Gila River by Y. Chauvin,2012.

# Appendix III – Sample Datasheet.

### 2011 Datasheet with original Hink & Ohmart



## 2022 Sample datasheet

# GRGWA Plot Description (1 of 2)

Observer:						A	dminist	trative U	Init:			
Recorder:						P	roject l	Jnit:				
Latitude (dd.dd Longitude (ddd. Elevation (ft):		):				0	Macroplo Pate (DE ime:	ot: D/MM/Y	YYY):			
			HIII Clans				~	1	1		e Witnes	
Macroplot Sizes		_	Hill Slope				_%			035 14	WILL LEG	CES ONE
Size (Acres)	1/10	-	Aspect (c	ircle one):	. N	E S	w	(	ν,	/		
Radius (Feet, Decimal Feet	_	-	Aspect az	imuth:			·	1				
Radius (Feet, Inches)	11' 9	37' 3"	Mag Decl	ination:						**Draw loc ging Used:		e on plot*
ORDER TAKEN: Tree Canop	py Cove		densiomet +	er)								
Hink & Ohmart D	Dominar	nt Struct	ural Class		Norti	h:					-	
					East:							- 1
Modified:				- 1	South	n:					-	- 1
					West	:					_	
		**SMALL	PLOT INCLU	DES ALL SE	EDLINGS OF	R SAPLIN	GS <5 INC	HES DRH/D	RC.**			
			Acre only) - Tr			1		·		re only) - Tre	e Regen, Sh	rubs & Cact
Species (IAM. Dead.			classes—Seed			Species	Condition		Diameter d	lasses—Supli	ings (inches)	)
37(5)	> 0 - 0.5'	> 0.51.5'	> 1.5' - 2.5'	>2.5' - 3.5'	>3.5' - 4.5'		(Like, Dead, Sirk)	>0-1"	>1-2"	>2-3"	>3-4"	>4-5"
New Mexico Forest and W		estoration in sion: 4/3/20			1		Precis Slope: Veget			percent lass estimatio	on or ±10%	

# **GRGWA Plot Description (2 of 2)**

		Nativity:	Į.	AERIAL COVER	(%) (ENTIRE 1/1	Oth acre plot)	
List by Species	Status	NEI		Estimate Aer	ial Cover % for Specie	s by Lifeform	
	(L, D, S)	Unk?	Tree	Shrub	Forb/herb	Gramanoid	Cactus
	-	-					
	-						-
TOTALS							

GROUND COVER (%) (ENTIRE 1/10th acre plot) (must total 100 %)										
Plant basal	Bole	Litter	Bare soil	Rock (>2,5in)	Gravel (< 2.5 in)	Water, Wet Soil	Total (%)			

ı	Comments on Species Composition and/or Ground Cover:
ı	
١	
1	

# **GRGWA Trees**

Observer/Recorder:\_\_ Project/Site/Plot.\_\_ Date

			1/1	Oth acre	plot (37' 3'	" radius)			
Tree#	Species	Tree cond.	ОВН	ORC	No. stems	Total Tree Ht	UCrBHt	Mistletoe (%)	Comments dam- age/disease, wit• ness tree, etc.
	$\vdash$					$\vdash$			
$\vdash$	$\vdash$								

# Appendix IV – Fuels Transect Data Sheet

## **GRGWA Surface Fuels**

#### Sheet 1 of 1: Fine Woody Debris—Coarse Woody Debris

Observe Recorde					Projec	t Unit:	
	ransect Length - 6' Transect Length - 35'		ransect Length - 60'		Date ( Time:	DD/MM/YYYY):	
	Class	Diameter (in)					
FWO	1-hr 10-hr	0 to 0.25 0.25 to 1.0		Contractoria	Seat by	5.0	24.47.578
	100-hr	1.0 to 3.0	-feet	13 41	- T	(T)	
CWD	1000-hr and greater	3.0 and greater	t-motor.	, ,	***	South Barry Segretation acquires colonies	Enall helics - Single Property of the State

	Transect	Azimuth	Slope	1 - Hr Count	10 - Hr Count	100 - Hr Count	Comment
oody Defer 200 hr fuel	1						
Fine Wibe (1, 10, 10	2						

	Transect	Slope	Log No.	Log Diameter	Decay Class	Comment
	_	-			-	
		+	+		+	
fuels						
(3000 hr fuels)						
2	-	+	+		+	
		_	_		_	

	Transect 1	45'	75'	Transect 2	45'	75'
8	Litter Depth (in)			Litter Depth (in)		
Utter &	Duff Depth (in)			Duff Depth (in)		
	Comments?			Comments?		

Precisions: Diameter: ±0.5 in ; decay class ±1 class ; Slope ±5 percent

#### Decay Class Description

- 1 All bark is intact. All but the smallest twigs are present. Old needles probably still present. Hard when kicked
- 2 Some bank is missing, as are many of the smaller branches. No old needles still on branches. Hard when kicked
- 3 Most of the bark is missing and most of the branches less than 1 in. in diameter also missing. Still hard when kicked
- 4. Looks like a class 3 log, but the sepwood is rotten. Sounds hollow when kicked and you can probably remove wood from the outside with your boot. Pronounced sagging if suspended for even moderate distances
- sagging if suspended for even moderate distances

  5. Entire log is in contact with the ground. Easy to kick apart but most of the piece is above the general level of the adjacent ground. If the central axis of the piece lies in or below the duff layer then it should not be included in the CWD sampling as these pieces act more like duff than wood when burned.

# Appendix V – Photo pages

See the attached photo comparison pages for each site.



11.16\_1C, facing center from north at 66'

(2011)



11.16\_1C, facing center from north at 66'



11.16\_1C, facing center from north at 66'

(2022)



11.16\_1N, facing north from center at 11.8'

(2011)



11.16\_1N, facing north from center at 11.8'



11.16\_1N, facing north from center at 11.8'

(2022)



11.16\_1E, facing east from center at 11.8'

(2011)



11.16\_1E, facing east from center at 11.8



11.16\_1E, facing east from center at 11.8'

(2022)



11.16\_1S, facing south from center at 11.8'

(2011)



11.16\_1S, facing south from center at 11.8'



11.16\_1S, facing south from center at 11.8'

(2022)



11.16\_1W, facing west from center at 11.8'

(2011)



11.16\_1W, facing west from center at 11.8'



11.16\_1W, facing west from center at 11.8'

(2022)



11.16\_2C, facing center from north at 66'

(2011)



11.16\_2C, facing center from north at 66'



11.16\_2C, facing center from north at 66'



11.16\_2N, facing north from center at 11.8'

(2011)



11.16\_2N, facing north from center at 11.8'



11.16\_2N, facing north from center at 11.8'

(2022)



11.16\_2E, facing east from center at 11.8

(2011)



11.16\_2E, facing east from center at 11.8'



11.16\_2E, facing east from center at 11.8'



11.16\_2S, facing south from center at 11.8'

(2011)



11.16\_2S, facing south from center at 11.8'



11.16\_2S, facing south from center at 11.8'



11.16\_2W, facing south at 11.8' (2011)



11.16\_2W, facing west from center at 11.8'



11.16\_2W, facing west from center at 11.8'

(2022)



11.16\_3C, facing center from north at 66'

(2011)



11.16\_3C, facing center from north at 66'



11.16\_2C, facing center from north at 66'



11.16\_3N, facing north from center at 11.8'

(2011)



11.16\_3N, facing north from center at 11.8'



11.16\_3N, facing north from center at 11.8'

(2022)



11.16\_3E, facing east from center at 11.8'

(2011)



11.16\_3E, facing east from center at 11.8'



11.16\_3E, facing east from center at 11.8'



11.16\_3S, facing south from center at 11.8'

(2011)



11.16\_3S, facing south from center at 11.8'



11.16\_3S, facing south from center at 11.8'

(2022)



11.16\_3W, facing west from center at 11.8'

(2011)



11.16\_3W, facing west from center at 11.8'



11.16\_3W, facing west from center at 11.8'

(2022)



11.16\_4C, facing center from north at 66'

(2011)



11.16\_4C, facing center from north at 66'



11.16\_4C, facing center from north at 66'



11.16\_4N, facing north from center at 11.8'

(2011)



11.16\_4N, facing north from center at 11.8'



11.16\_4N, facing north from center at 11.8'

(2022)



1.16\_4E, facing east from center at 11.8' (2011)



11.16\_4E, facing east from center at 11.8'



11.16\_4E, facing east from center at 11.8'

(2022)



11.16\_4S, facing south from center at 11.8'

(2011)



11.16\_4S, facing south from center at 11.8'



11.16\_4S, facing south from center at 11.8'

(2022)



11.16\_4W, facing west from center at 11.8'

(2011)



11.16\_4W, facing west from center at 11.8'



11.16\_4W, facing west from center at 11.8'